Big data og data assimilering i hydrologisk modellering

Henrik Madsen DHI

Hydrologidag 2019, Odense, 22. oktober 2019

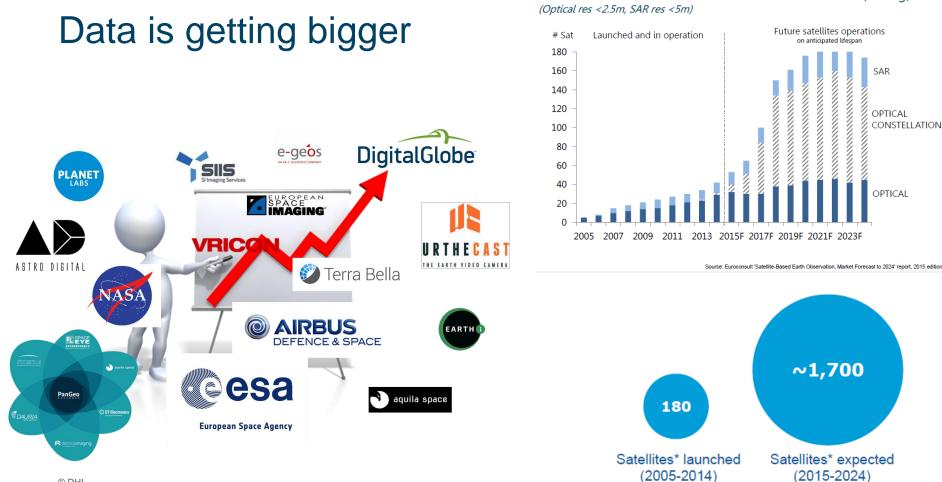


Transforming data into operational decisions

Only 5-10% of data collected in a typical utility are utilised for actionable information

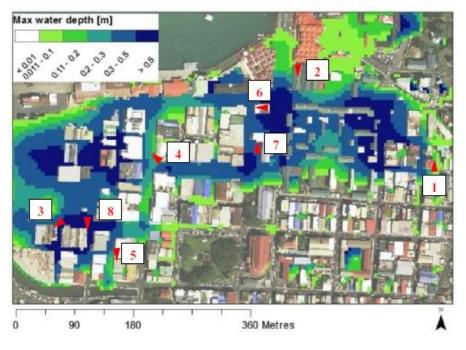
(Global Water Intelligence, 2016)





HR Commercial Earth Observation satellites to 2024 (>50kg)

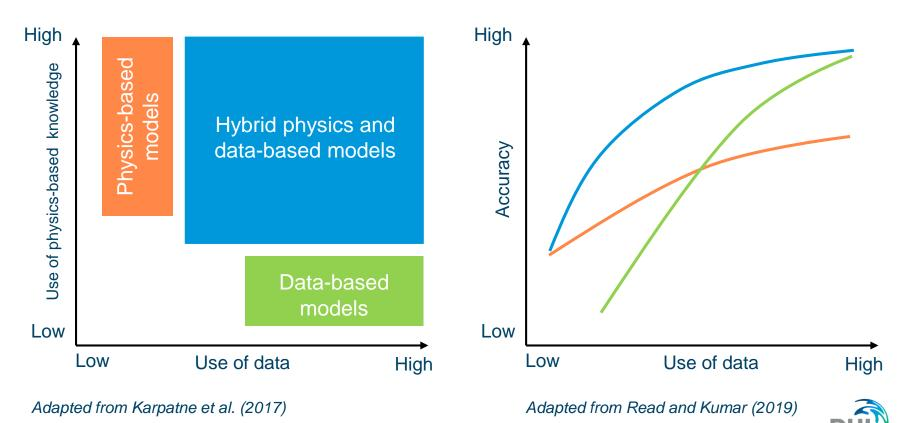
And more diverse



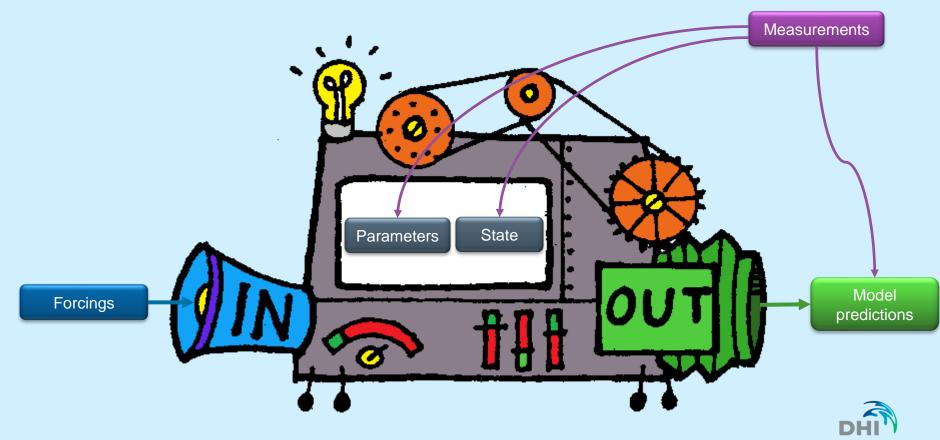
René et al. (2015)



Predictive models

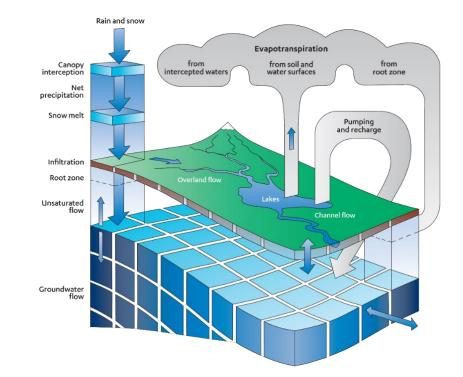


Data assimilation



Big Data challenges

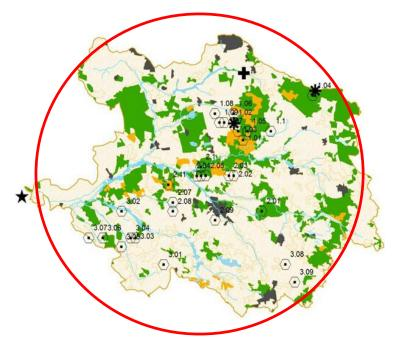
- Data sources represent
 - Different temporal dynamics
 - Different spatial resolution (supporting scale)
 - Different measurement uncertainties and representation errors



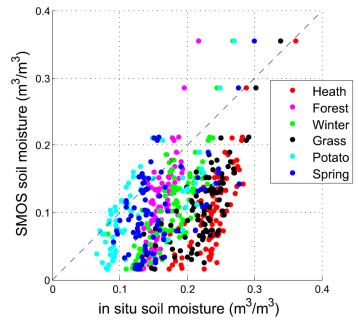


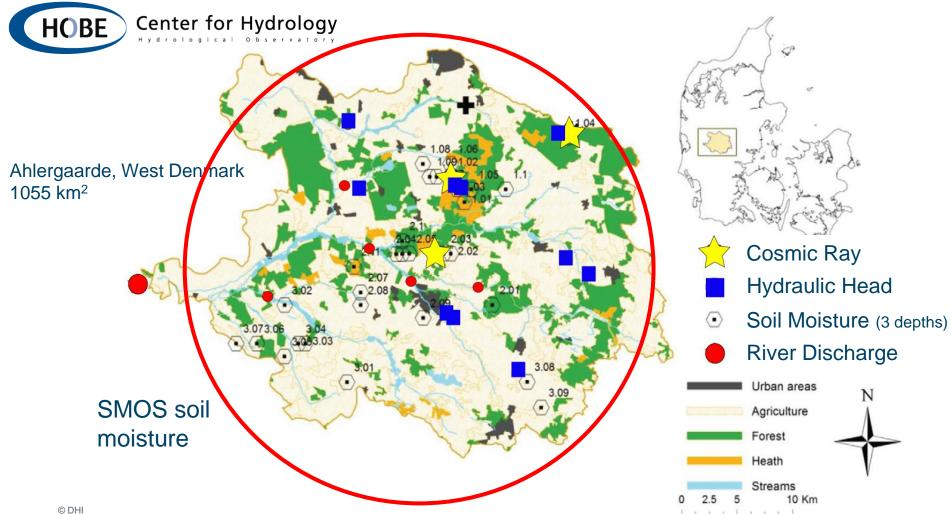
Challenges – SMOS soil moisture

Coarse resolution (~44 km)



Bias (0.02 – 0.23 m³/m³)



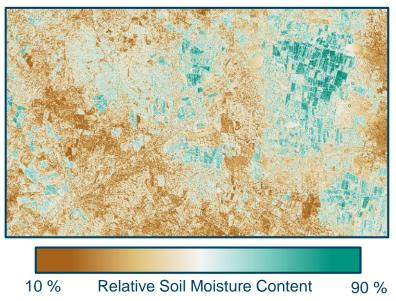


High-resolution soil moisture product based on Sentinel-1

1 km



10 m





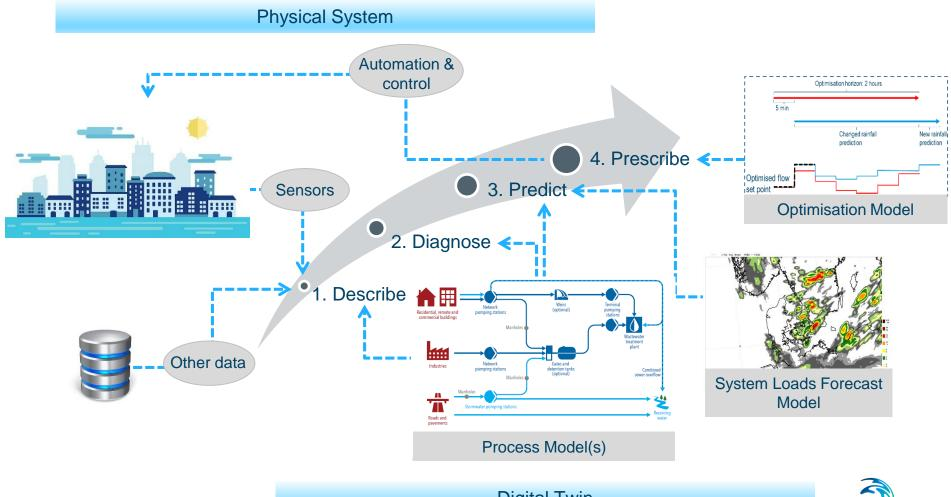
-

Global Hydrological Model









Digital Twin

Thank you

Henrik Madsen hem@dhigroup.com

