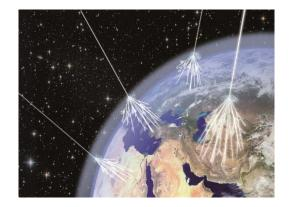
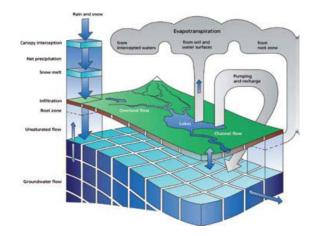


HOBE – the Danish Hydrological Observatory 2007 - 2019

Karsten Høgh Jensen University of Copenhagen









Funding

64.8 mill. DKK from VILLUM FONDEN

~30 mill. DKK additional funding from various sources



Partners: University of Copenhagen Aarhus University Technical University of Denmark Geological Survey of Denmark and Greenland Danish Meteorological Institute



Outputs

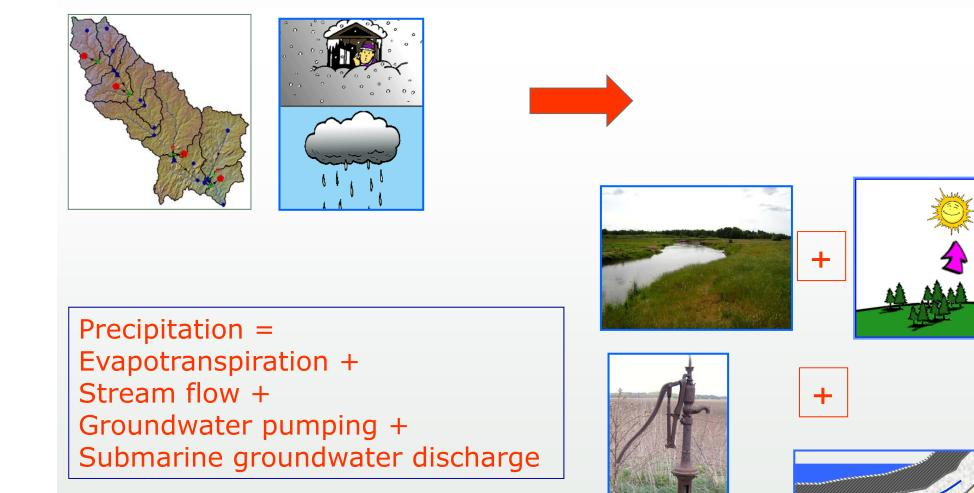
PhDs

➔ Graduated: 24

- → Still enrolled:5
- Postdocs: 21
- International journal papers: 122
- Internal conference presentations:160
- Danish journal papers:10
- Technical reports: 4
- Popular science: 2
- Newspaper articles, press releases, TV: 8



Original point of departure: Problems with closure of water budget





General motivations for hydrological observatories

- Lack of knowledge on the hydrological processes at catchment scale
- Lack of knowledge on the non-linear interaction and feed-back mechanisms between hydrological compartments at catchment scale
- Lack of knowledge on catchment response to land and climate change
- New developments in sensor technologies and measurement techniques for state variables and fluxes for different spatial and temporal scales (ground-based, air-borne, satellite-borne sensors)
- New developments in modeling distributed and integrated modeling
- Provision of access to high-quality data for the research community
- Development of state-of-the-art methods technologies to practical applications



Hydrological observatories

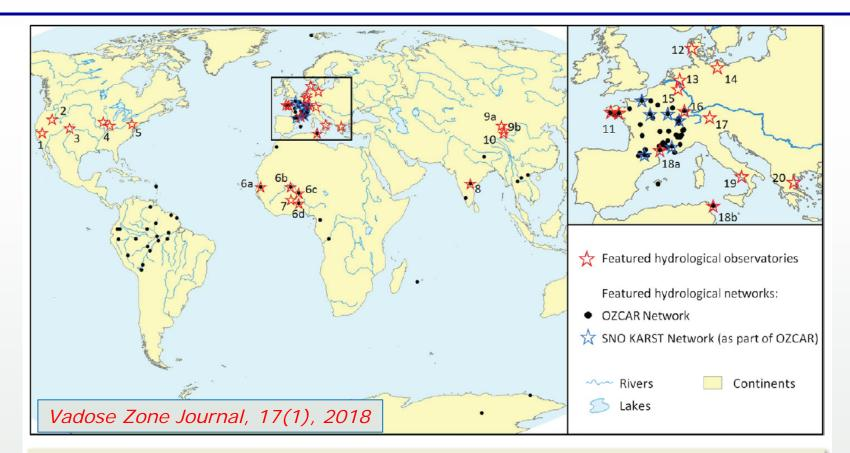
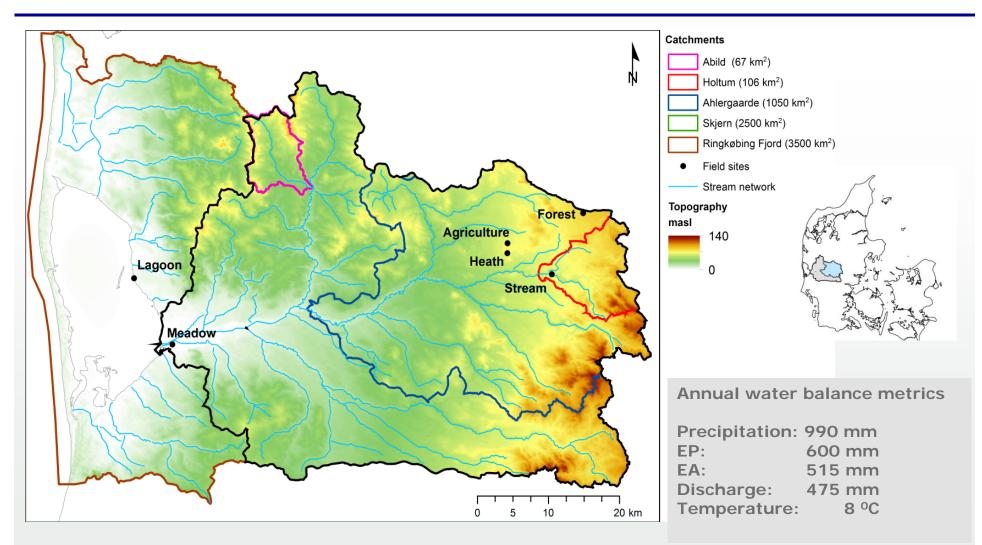


Fig. 1. World map showing the locations of the hydrological observatories featured in this special section: Southern Sierra CZO (1), Reynolds Creek Experimental Watershed and CZO (2), East River, Colorado, watershed (3), Intensively Managed Landscape CZO (4), Susquehanna Shale Hills CZO (5), AMMA-CATCH observatory network (6a,6b), WASCAL observatory (7), Hyderabad observatory (8), Heihe Observatory Network (9a), CHOICE observatory (9b), Qinghai Lake Basin CZO (10), AgrHyS Observatory (11), HOBE Hydrological Observatory (12), TERENO-Rur Hydrological Observatory (13), TERENO-NE Observatory (14), Hupsel Brook catchment (15), Strengbach catchment (16), TERENO Pre-Alpine Observatory (17), OMERE observatory (18a,18b), Alento Hydrological Observatory (19), and Pinios Hydrological Observatory (20). Research sites belonging to the OZCAR CZO network, including some featured hydrological observatories and the SNO KARST network, are also located on the world map.



Study area - Skjern catchment and associated subcatchments – nested approach





Long-term observations of Q, P, ET, GWL

		•	•	Skjern Catchment			
Table 1. National monitoring and observations within and in the neighborhood of the HOBE catchment.							
Variable	No. of stations	Time period	Temporal resolution	Data provider			
Precipitation							
Manual recording	33	1870–2009 (start times vary among the stations)	daily	Danish Meteorological Institute			
Automatic recording	22	2010-present	10 min	Danish Meteorological Institute			
Gridded precipitation product (10 by 10 km)		1989–present	daily	Danish Meteorological Institute			
Climatic variables (incoming shortwave radiation, wind speed, relative humidity, air temperature, air pressure)	7	longest record from 1875	recent data hourly	Danish Meteorological Institute			
Gridded climate data product (20 by 20 km)		1989–present	daily	Danish Meteorological Institute			
Discharge	11	longest record from 1920	hourly	Danish Center for Environment and Energy			
Observation wells	\sim 3000	earliest observations from beginning of 1900	vary from well to well	Geological Survey of Denmark and Greenland			



Evidence of climate change in Ahlergaarde catchment

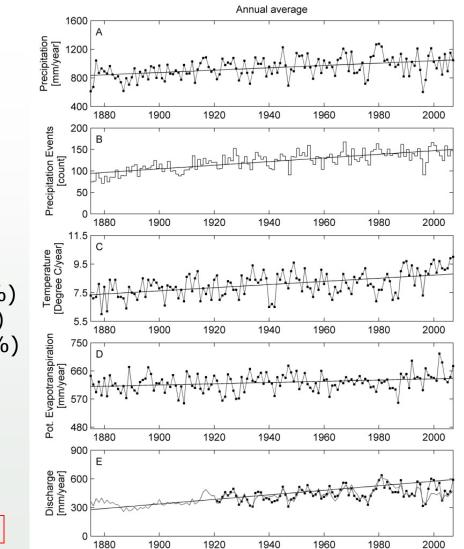
Increase per decade

- Temperature: 0.1 °C
- Precipitation: 16 mm
- Etp: 2 mm
- River discharge: 13 mm

Increase over 133 years

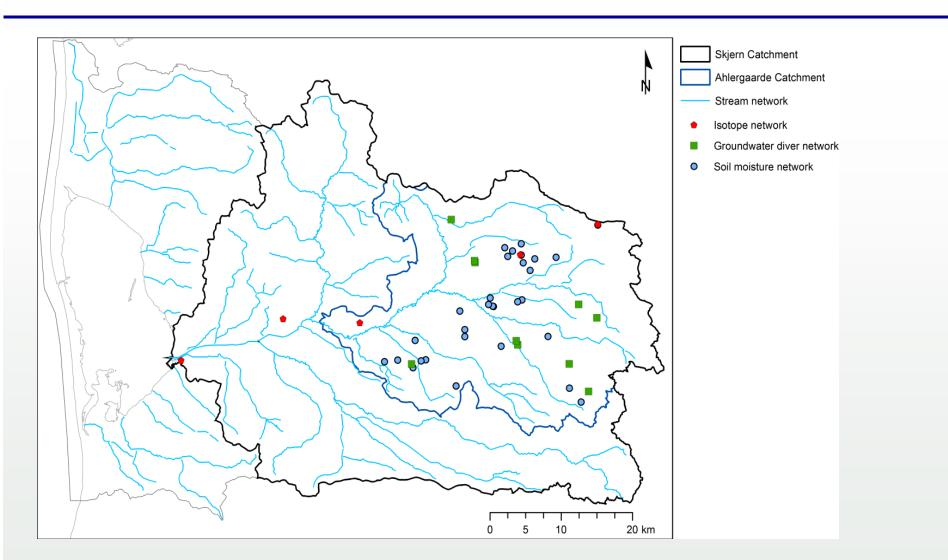
- Temperature: 1.4 °C (18%)
- Precipitation: 218 mm (26%)
- Etp: 25 mm (4%)
- River discharge: 166 mm (52%)

Karlsson et al., 2014





Dedicated observations



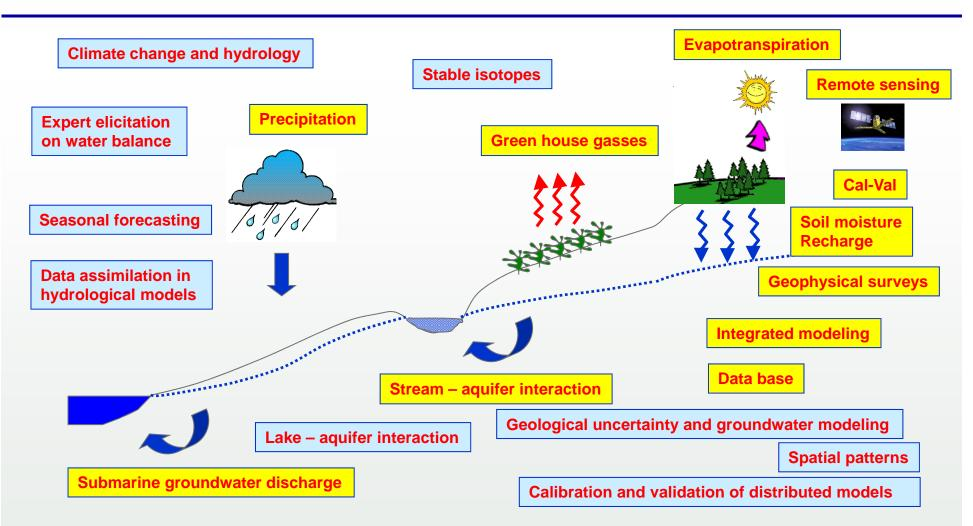


New instrumentation techniques





Project components





Research issues: Precipitation

- Measurement and bias-correction of precipitation at local scale (rain gauges)
- Estimation of precipitation at catchment scale (weather radar)
- Analysis of precipitation processes across the catchment
- Quantification of uncertainty propagation in the hydrological system

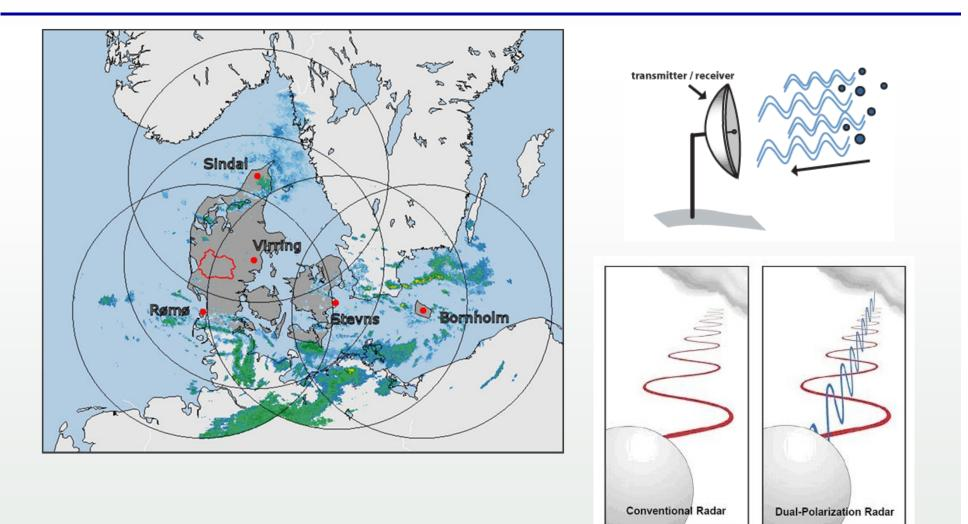


22200		0000
00000		
acces	ere a a a a a a a a a a a a a a a a a a	
ecco	· · · · · · ·	
~~~~~	Preas	
20000	1	6666
	100000000	Val da
0,0,0,0	10000000000	4 4 4 4
0,0,0,0	000000000	- 1 x
anort	1 1 1 1 1 1 1 1 1 1	1015
0.0.00	1 4 4 9 9 9 9 1	
00000	0 0 0	1.1.1
00000		551
0.0.0.00		661
0.000		111
0.0.0.0.0	********	1111
00000	1	A

	Standard	Local	Dynamic 2000 -
Month	1960 - 1990	1989 - 1999	2000 - 2003
1	1.38	1.27	1.19
2	1.39	1.29	1.27
3	1.33	1.27	1.21
4	1.23	1.23	1.16
5	1.13	1.14	1.11
6	1.11	1.11	1.09
7	1.1	1.11	1.09
8	1.1	1.08	1.09
9	1.11	1.09	1.09
10	1.13	1.1	1.11
11	1.22	1.2	1.13
12	1.35	1.22	1.21
Average	1.22	1.18	1.15

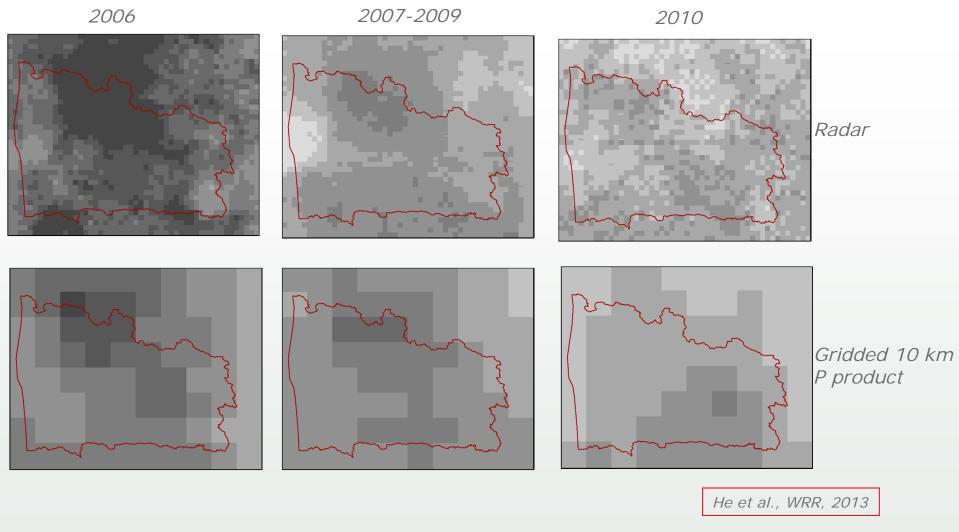


#### Precipitation estimate at catchment scale: Weather radars



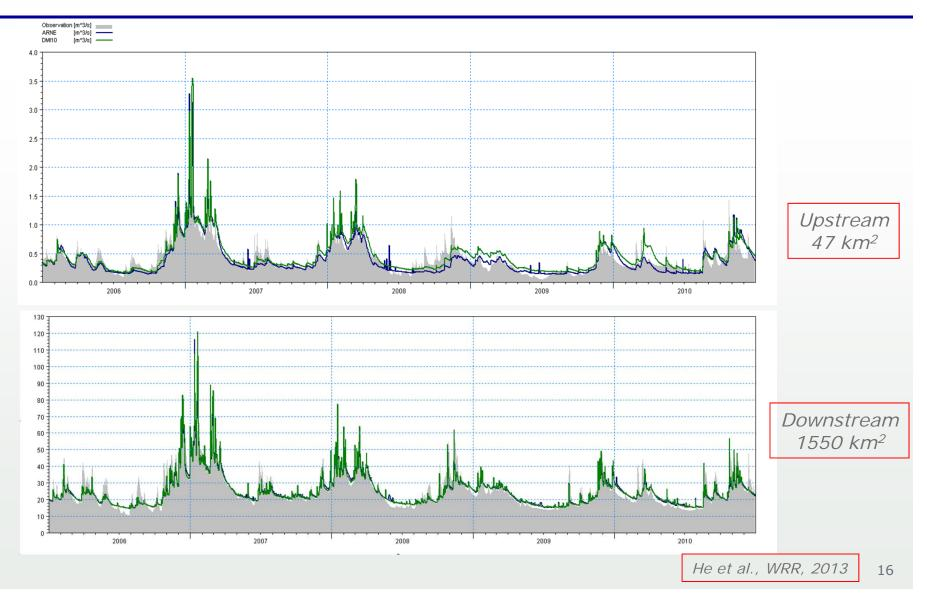


#### Radar (single-pol) and rain gauge based precipitation



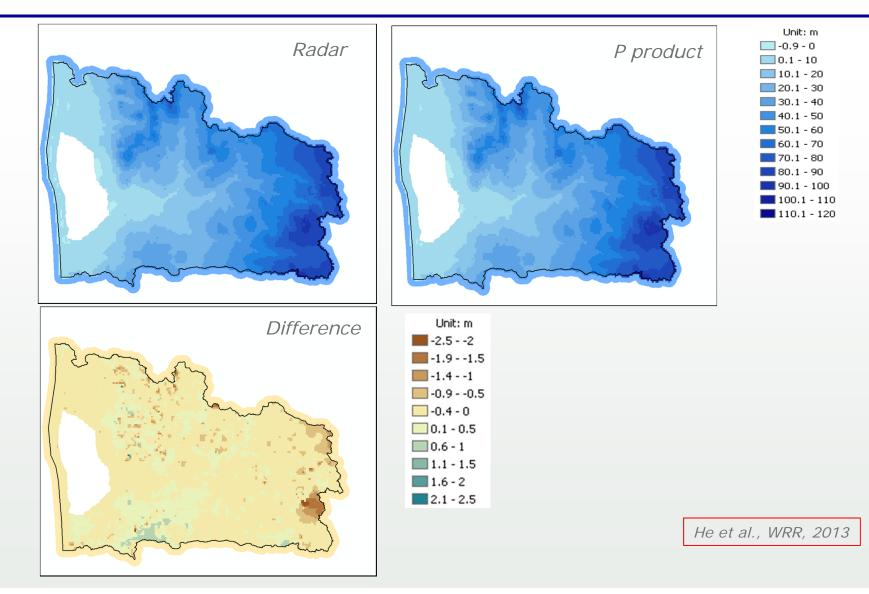


# Simulated discharge of upstream and downstream stations





#### Average groundwater head (2006-2010)






#### Research issues: Evapotranspiration

- Measurement of ET for different vegetation types at local scale
  - → Measurements used for constraining modeling
- Estimation of ET at intermediate scale
- Estimation of ET at catchment scale

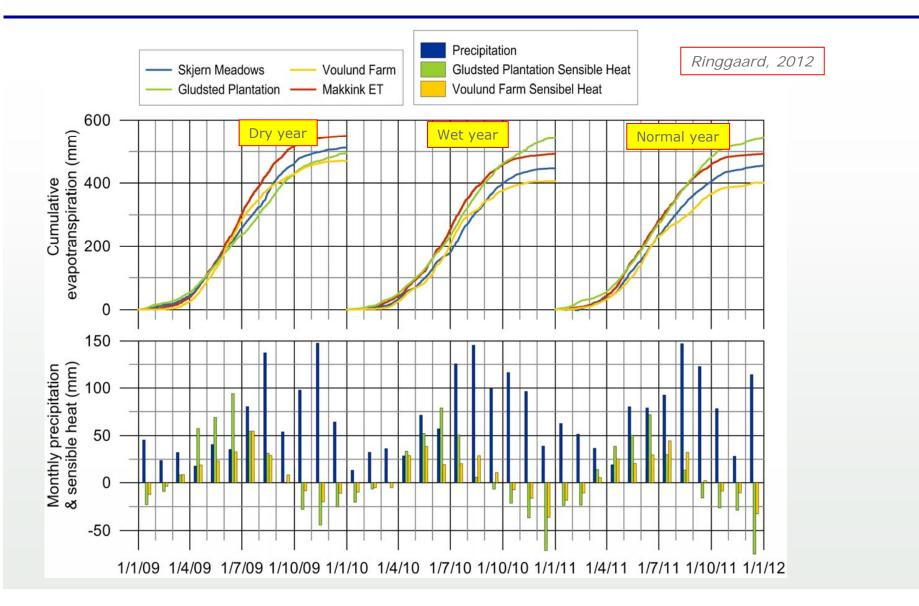


#### ET at local scale: Three flux towers





#### ET for three land surfaces





## Evapotranspiration: Intermediate scale measurements using UAV



Fixed-wing **UAV** (Q300, QuestUAV, UK) 2.2 m wingspan; payload of 2 kg ~30 min in air; 60 km/h; flying height of 90 m

Optris PI 450 LightWeight **thermal infrared camera** Detects infrared energy in the 7.5-13 µm; 380 g; 16 bit radiometric resolution; array of 382 x 288 pixels

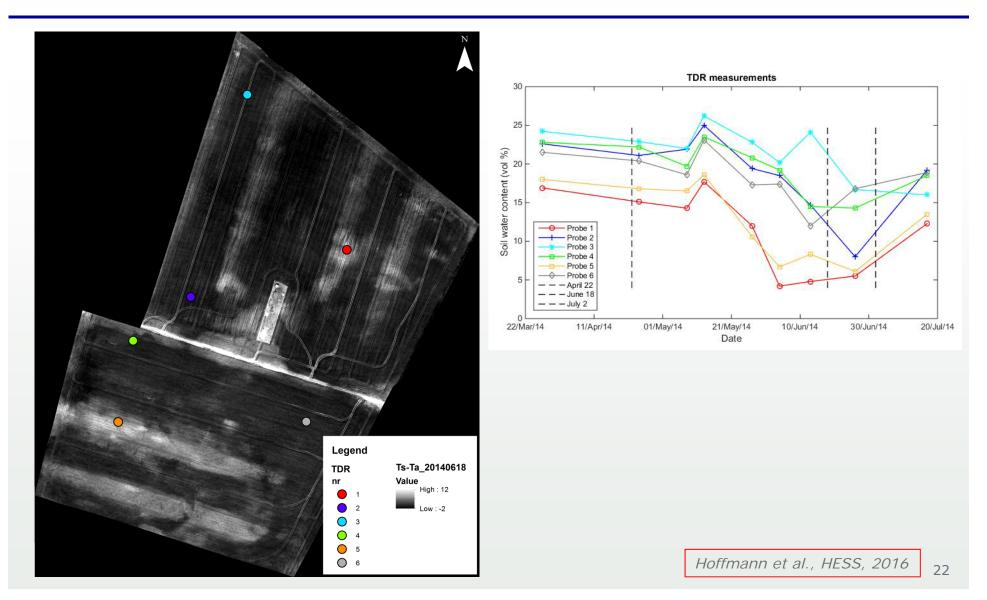
Panasonic Lumix **RGB camera** Consumer grade camera; detects energy in the red, green and blue bands; jpeg format



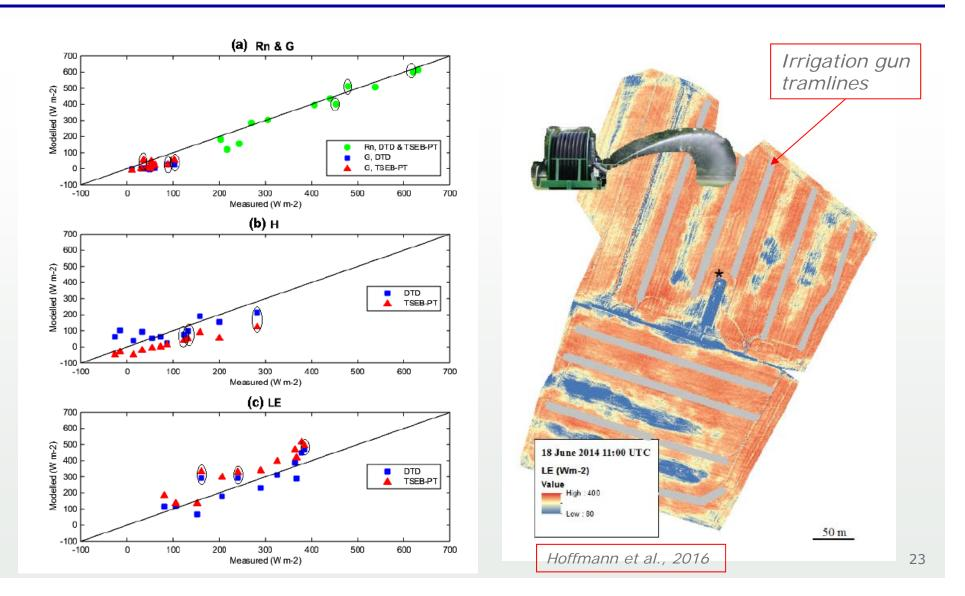




#### Mapping of surface temperature

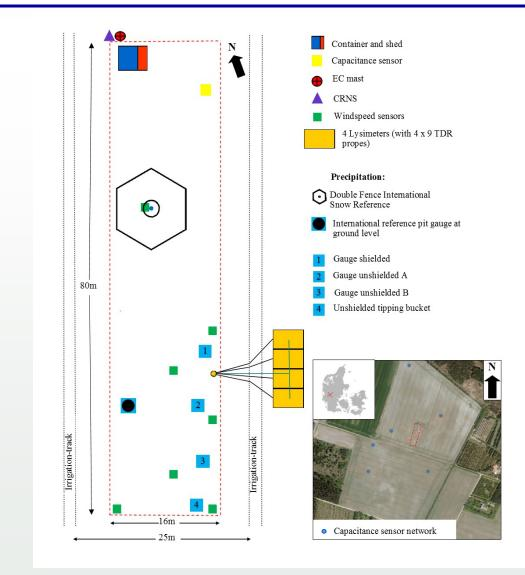


Estimates of energy fluxes using two-source energy balance and dual temperature difference models





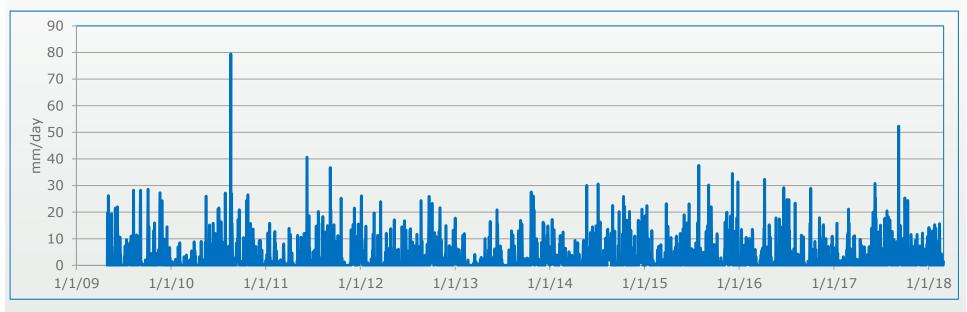
#### Layout of agricultural field observatory





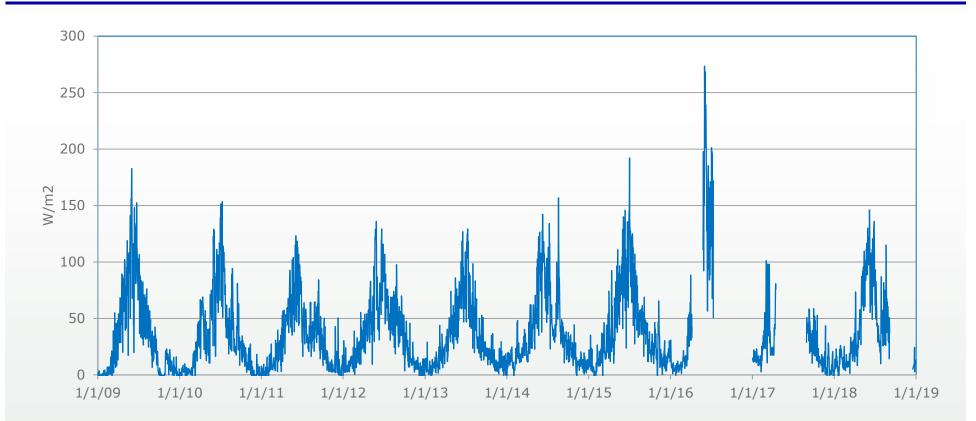
#### Rainfall – Best of Voulund





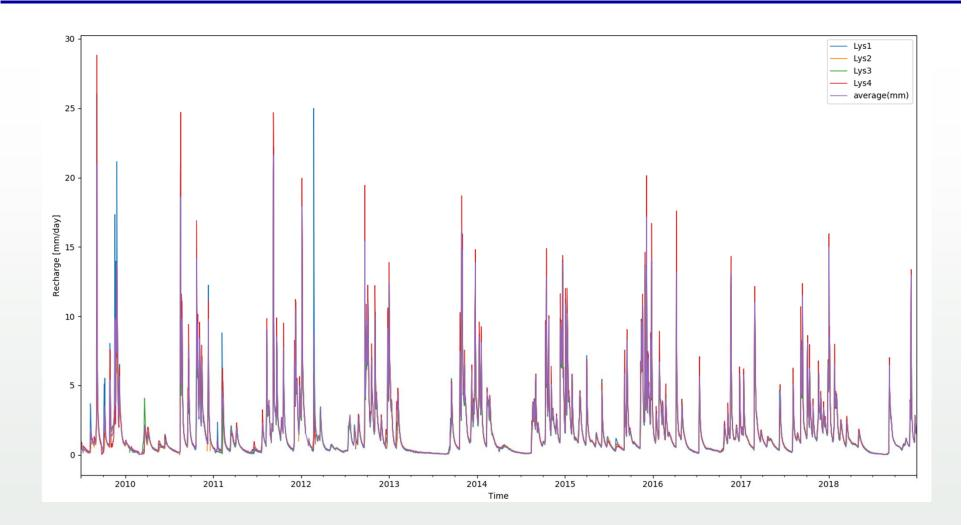


#### Flux measurements of ET (Latent heat)

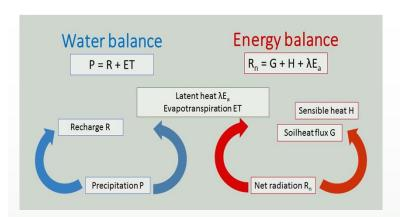


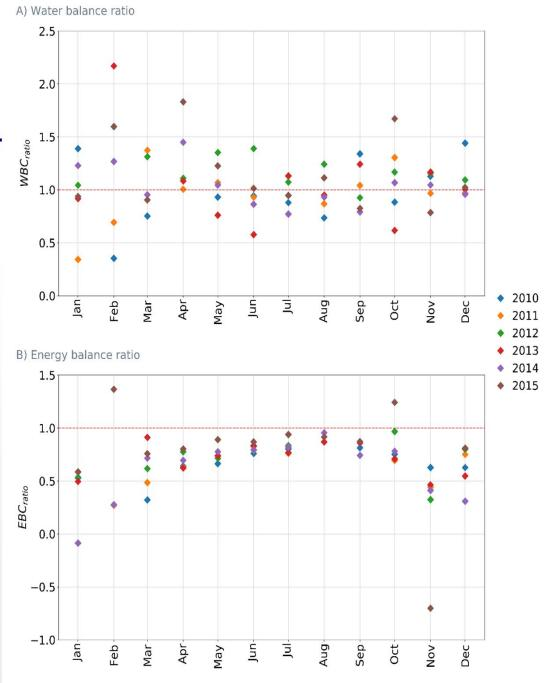


#### Recharge meaurements in lysimeters



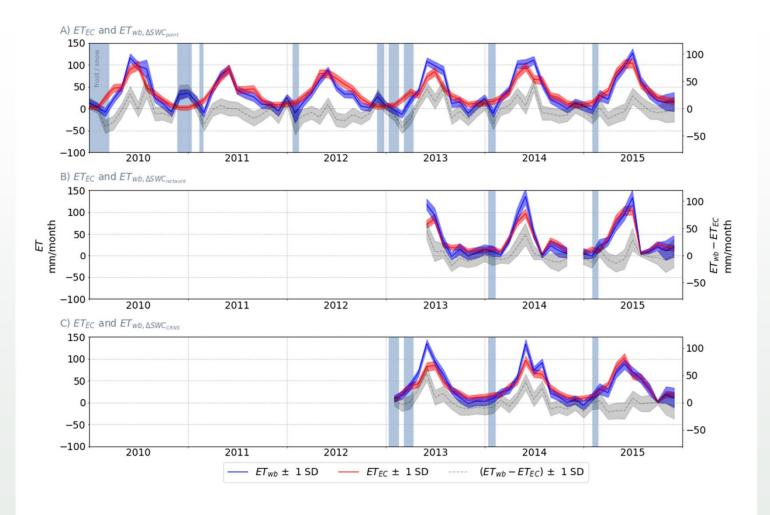
#### Water and energy balances for agricultural site







#### Comparison $ET_{EC}$ and $ET_{wb}$



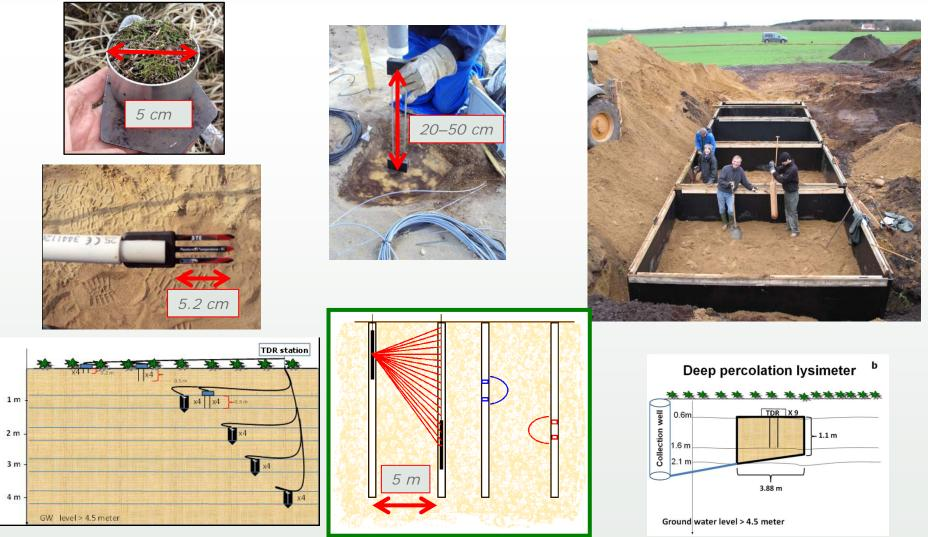


#### Research issues: Soil moisture

- Measurement and estimation of soil moisture at different spatial scales
- Interaction between vegetation and soil moisture
- Scaling of soil moisture measurements
- Use of soil moisture for estimating water balance at the local scale
- Use of soil moisture for constraining distributed models
- Use of soil moisture for data assimilation in distributed models

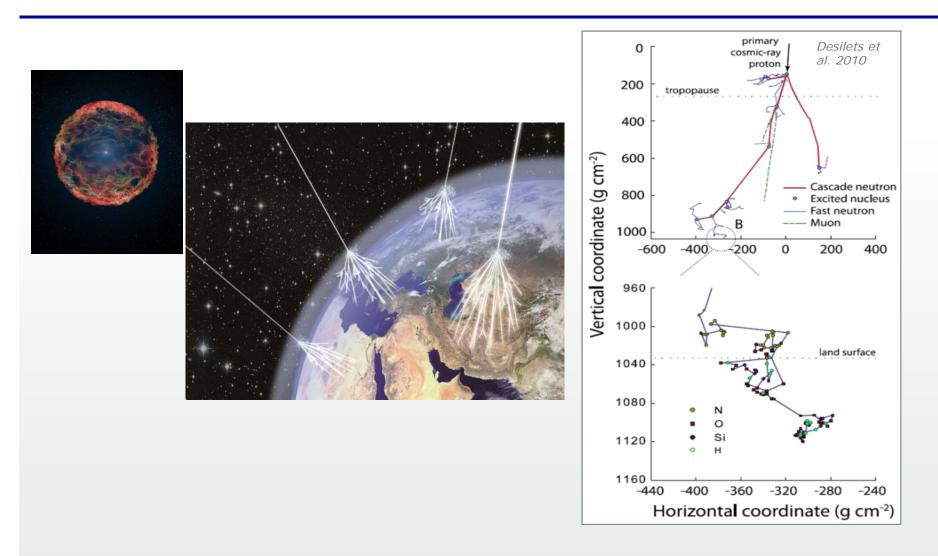


#### Soil moisture and recharge at local scale: Agricultural field observatory



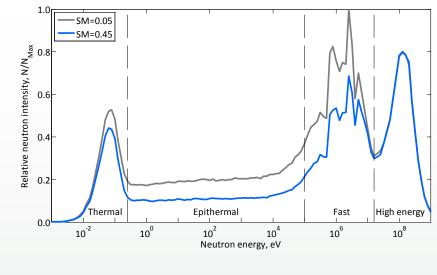


#### Soil moisture at intermediate scale: Cosmic ray

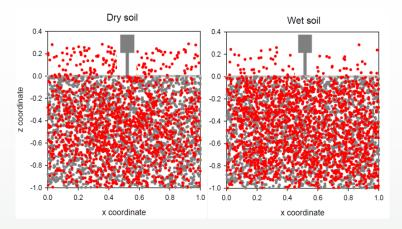


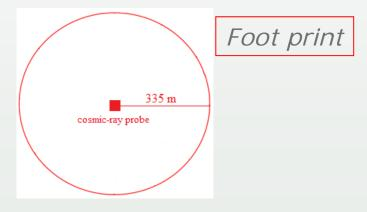


#### Soil moisture at intermediate scale: Cosmic ray



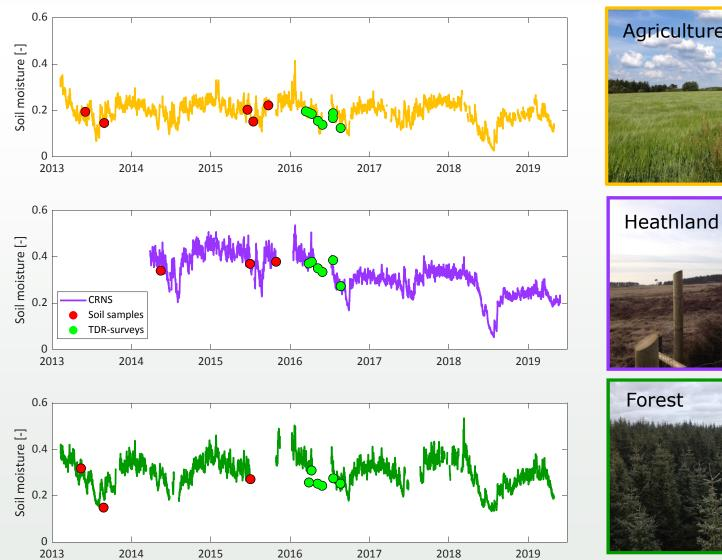
Neutron intensity and soil water content are inversely correlated







# Times series of soil moisture based on the cosmic ray method



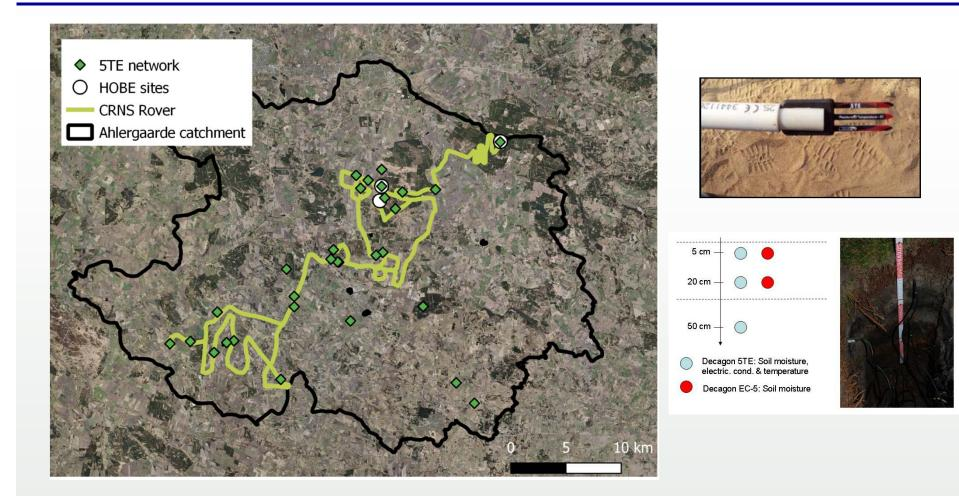




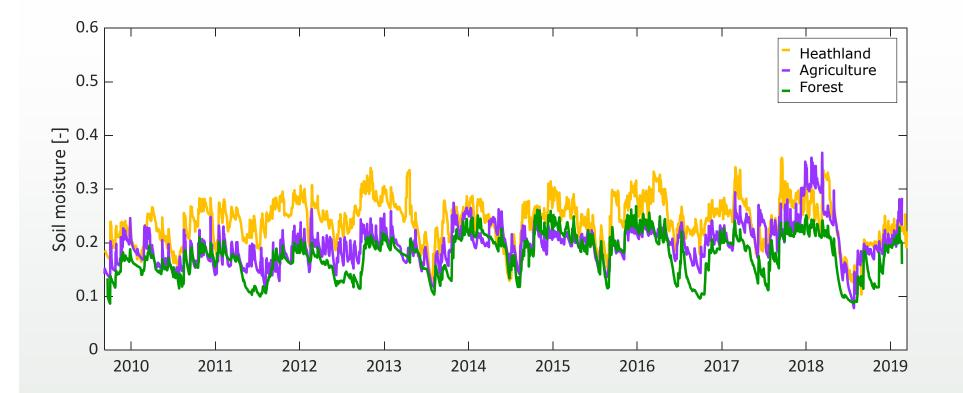




## Soil moisture at regional scale: Distributed soil mositure network

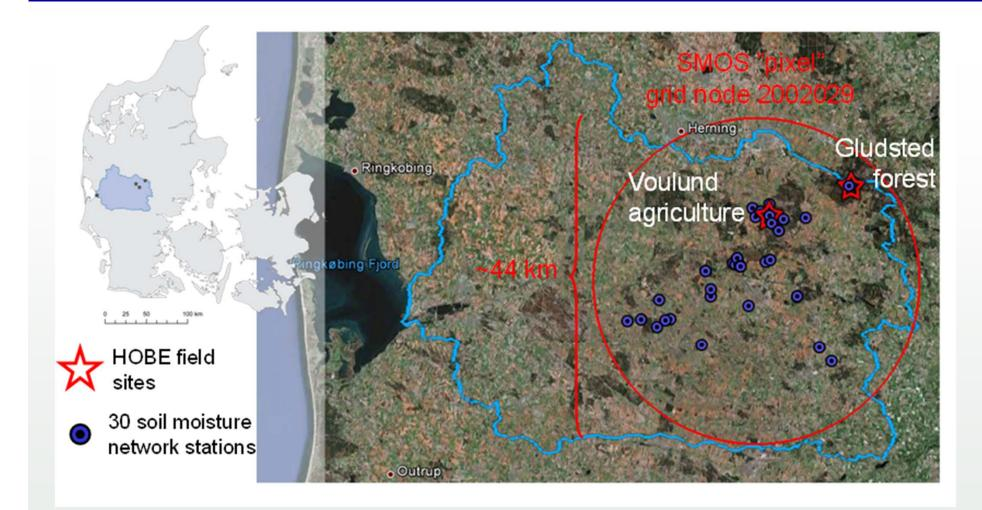


Time series of mean daily soil moisture based on soil moisture network



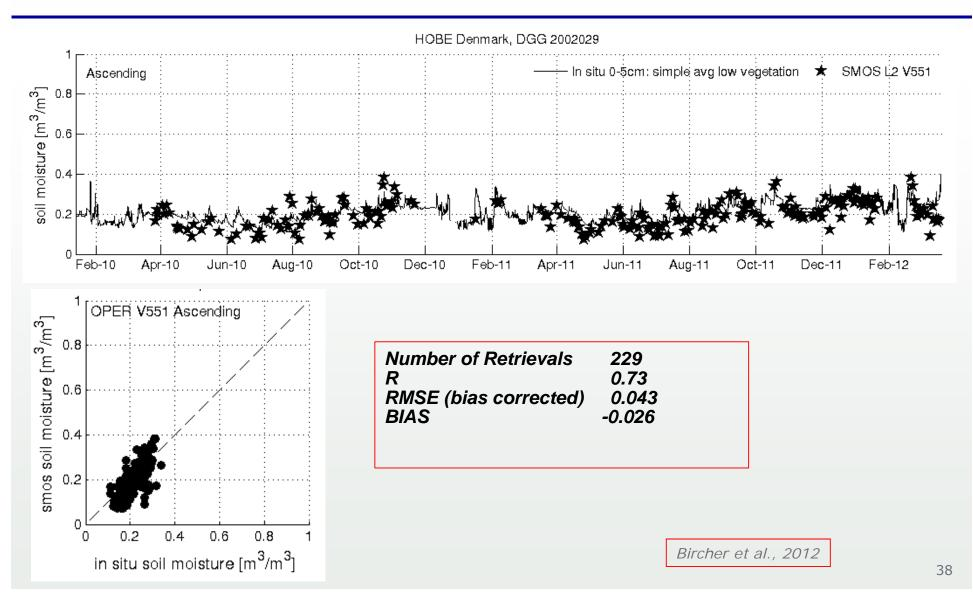


## Soil moisture at larger scale: SMOS





## CalVal: SMOS retrieved soil moisture and measurements

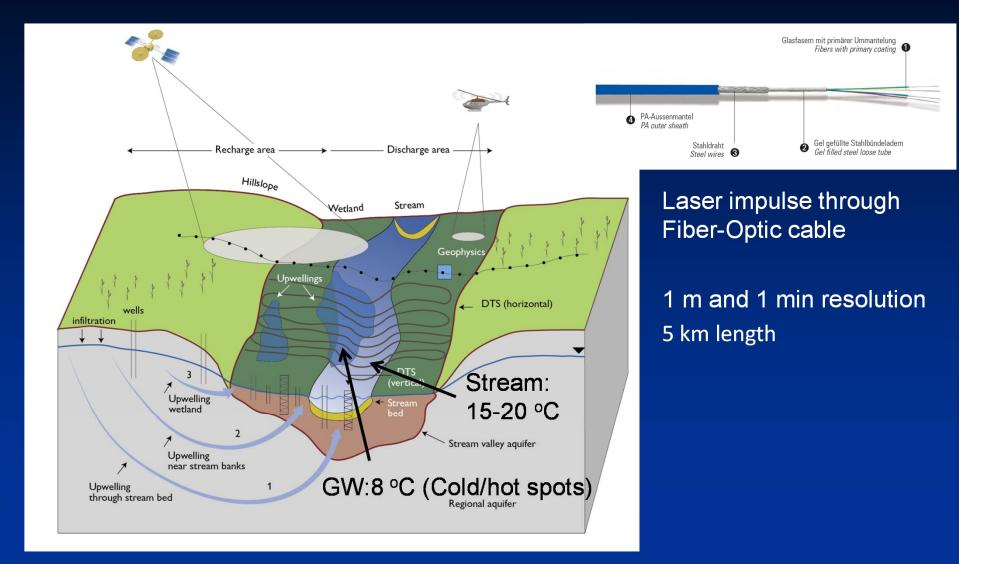




Research issues: Groundwater – surface water interaction

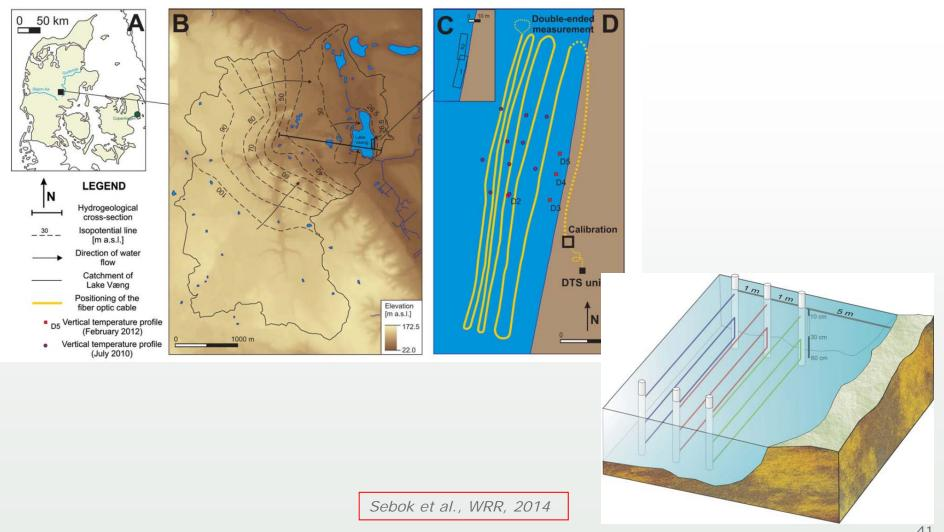
- Analyze temporal and spatial patterns of interaction using hydrogeological, geophysical, and tracer techniques
- Particular focus on temperature as a tracer
- Scaling to catchment scale

## Thermal Imaging (DTS)



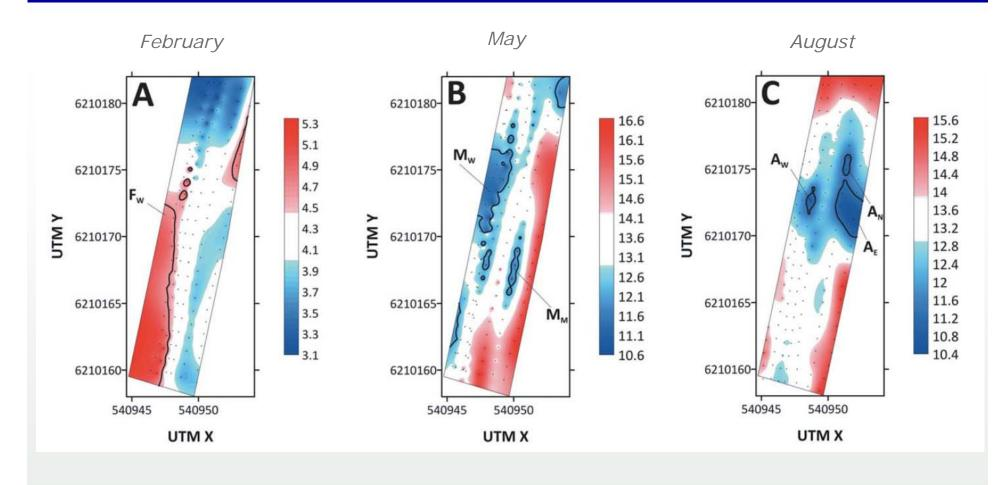


## Measuring discharge into a lake by DTS





## Daily minimum temperatures



Sebok et al., WRR, 2014

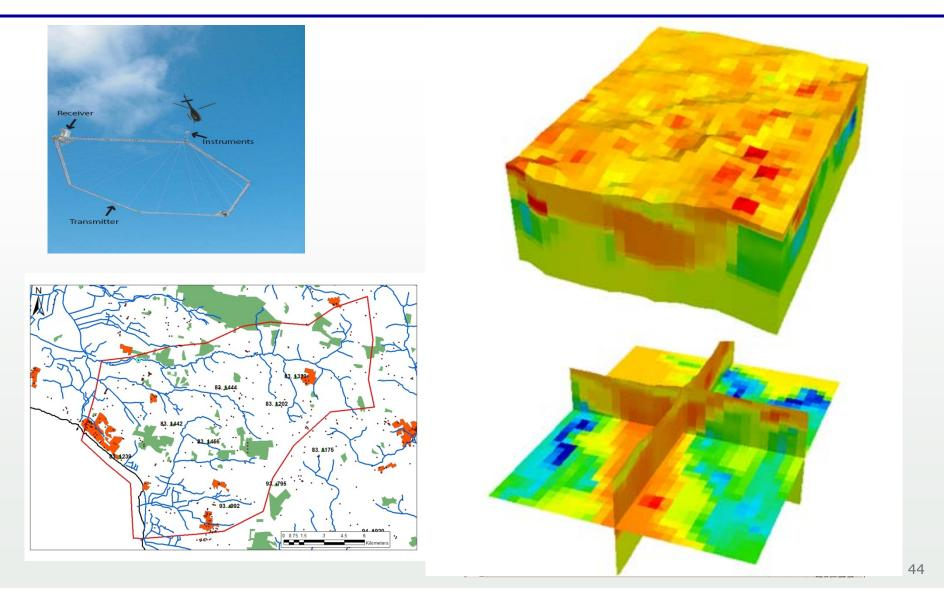


Research issues: Geological heterogeneity and groundwater flow and transport

- Geostatistical methods MPS and TPROGS for simulations of geological realizations
- Airborne electro magnetic (AEM) data for soft-conditioning
- AEM data for developing Training Image (TI)



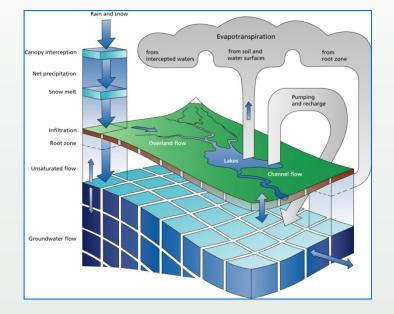
## AEM surveys and geological heterogeneity





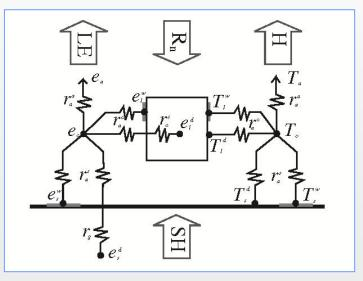
## Research issues: Integrated modeling

- Integration of monitoring data, measurements and experimental data representing various temporal and spatial scales
- Application of monitoring data, measurements and experimental data for multi-objective constraining of model
- Spatial calibration and evaluation of distributed hydrological model



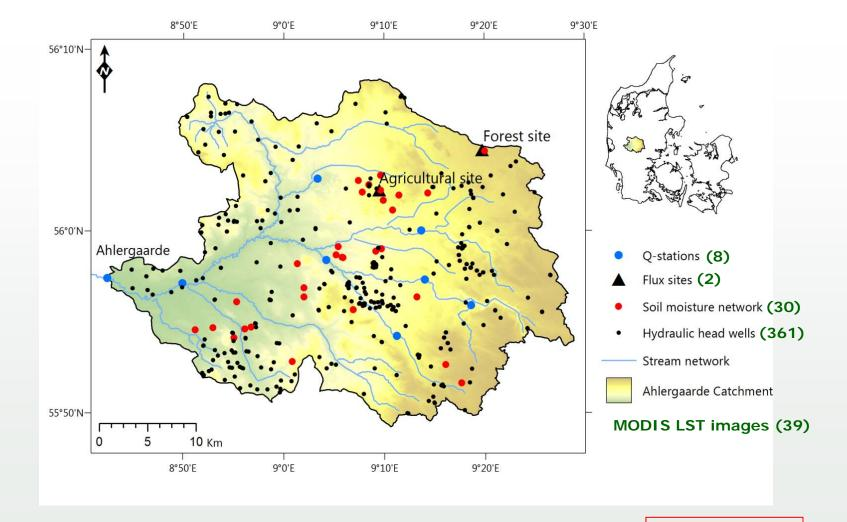
#### MIKE SHE

Land surface model (energy based)



# HOBE

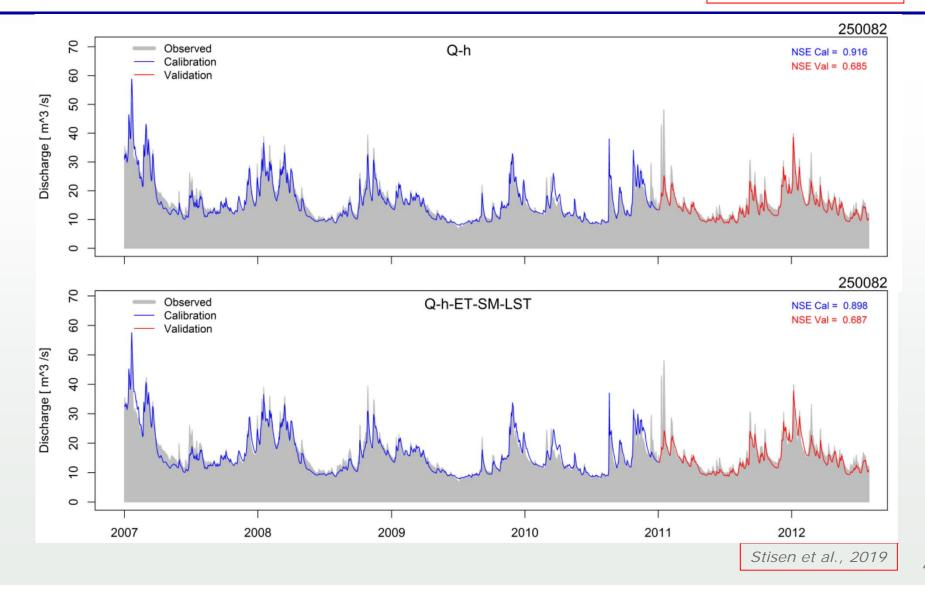
## Model area





## Calibration and validation results

Stisen et al., HYP, 2019



47



## Major research findings

- Development and testing of innovative measurement technology
- Development of improved precipitation correction model for the whole DK
- Identification of energy fluxes over three dominant land-surface types
- Near-surface measurements from soil moisture network contributed to cal/val experiments and model calibration
- Innovative developments of the cosmic ray technique
- Innovative application of nature's own tracers: temperature and isotopes
- Integration of ground-based and air-borne geophysical data in hydrological models
- Integration of remote sensing in hydrological models
- Better estimates of water balance at different spatial scales
- Much more certainty of hydrological fluxes and associated uncertainty than before HOBE
- Quantification of uncertainties



## HOBE beyond September 2019

- ICOS will maintain the three flux stations until 2021
- Data will be retrievable from ICOS and ENOHA data bases
- Web maintained at a low level



## Web site: http://www.hobecenter.dk/

